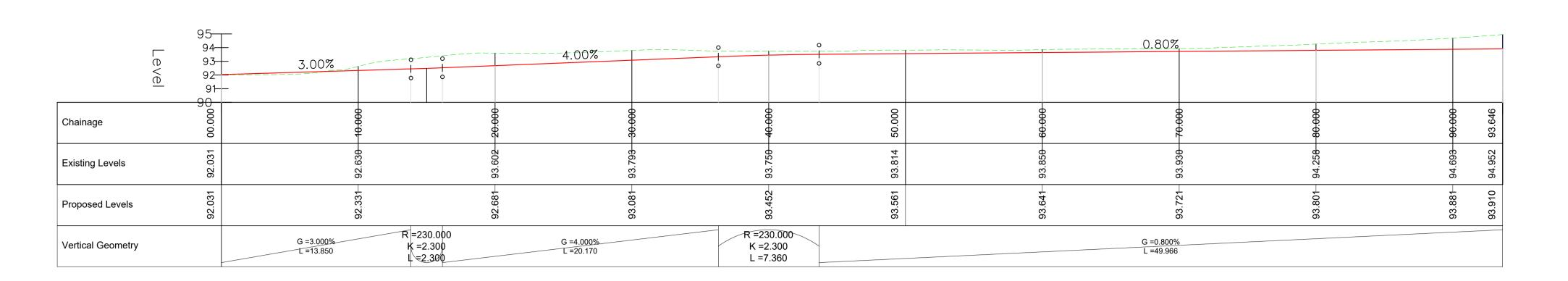
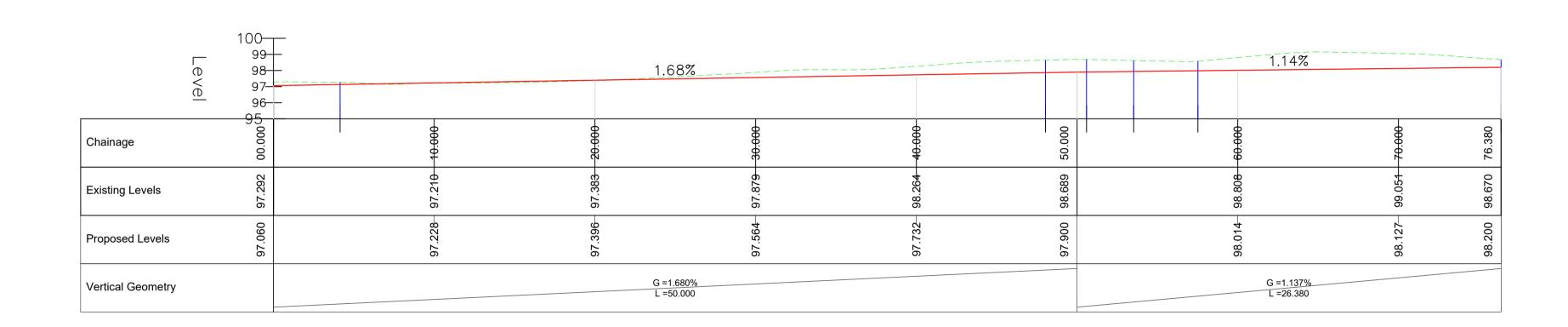
MAIN ACCESS ROAD - LONGSECTION

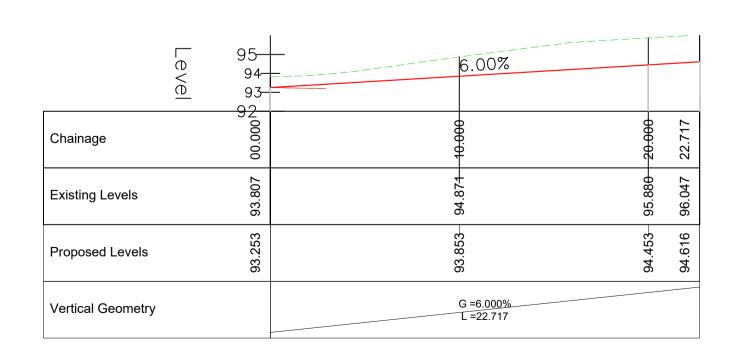


PATHWAY NO.1 - LONGSECTION



PATHWAY NO.2 - LONGSECTION

ROAD NO.2 - LONGSECTION



	100 99 98 97 96 95 94 0 93 92 0 91 90 89 88 87 86	-	 6.08%		
Chainage	85 000:00		20:000	30.989	39.233
Existing Levels	94.664	93 870	92.349	91.08 5	89.592
Proposed Levels	93.993	33 33 33	92.777	92.170-	91.609
Vertical Geometry			G =-6.078% L =39.233		

NOTES:

All dimensions in metres.

Do not scale from drawing.

For any discrepancies found please consult with design office.
This drawing should be read in conjunction with all contract drawings, documents and specifications.

Proposed Ground

Existing Ground

Rev	Ву	Date	Description	
Drav		Status		

PLANNING Project Title:

Housing Development, Nash's Boreen, Fair Hill, Cork City

Drawing Title:

Estate Roads (Long Sections)

Cork City Council



M.H.L & Associates Ltd. Consulting Engineers

Tel: 021-4840214 Fax: 021-4840215 E-Mail:info@mhl.ie

Designed:	Drawn:		Checked:	
GW	GW		KM	
Scale: H; 1:200, V; 1	:40 @ A3	Date:	Feb 2022	
Job No:	Drawing	No:	Revision:	
21029HD	NBHD_ERLS_P01			