





Upper Glanmire Pedestrian Safety Scheme

Key to symbols Drawn Description Ch'k'd App'd Status Stamp NOT FOR CONSTRUCTION Little Island Cork Ireland **MACDONALD** T +353 (0) 21 4809800 F +353 (0) 21 4809801 W www.mottmac.com Cork City Council Upper Glanmire Pedestrian Safety Scheme Cover Sheet Designed E.PETERS EP Eng check A.COSTELLO MM | Coordination | A.COSTELLO M.MATYSZCZAK Dwg check E.PETERS EP Approved J.HAWE MMD Project Number Scale at A1 Security STD 229101013 Suitability Description Suit. Code Suitable for Review & Comment 229101013-MMD-0000-XX-DR-C-0001 P01

© Mott MacDonald Ireland

This document is issued for the party which commissioned it and for specific purposes connected with the captioned project only. It should not be relied upon by any other party or used for any other purpose.

We accept no responsibility for the consequences of this document being relied upon by any other party, or being used for any other purpose, or containing any error or omission which is due to an error or omission in data supplied to us by other parties.

Upper Glanmire Pedestrian Safety Scheme

Schedule of Drawings

Drg. No.

229101013-MMD-0000-XX-DR-C-0001 229101013-MMD-0000-XX-DR-C-0002 229101013-MMD-0000-XX-DR-C-0003 229101013-MMD-0000-XX-DR-C-0005

Filename

Cover Sheet
Schedule of Drawings
Project Boundary
Typical Cross Section
General Layout

Notes This drawing to be read in conjunction with all relevant Engineers drawings and specifications. All dimensions are in metres (m).

3. Use figured dimensions only. Do not scale from this drawing. All dimensions to be checked on site.

4. All levels in metres O.D. (Malin)

5. All coordinates relate to ITM - Irish Transverse Mercate

6. Drawing to be read in conjunction with drawings 229101013-MMD-0000-XX-DR-C-0001 to 229101013-MMD-0000-XX-DR-C-0005.

Cev to symbols

Red Site Boundary

NOT FOR CONSTRUCTION

MOTT MACDONALD

5 Eastgate Avenue
Eastgate
Little Island
Cork
Ireland
T +353 (0) 21 4809800
F +353 (0) 21 4809801
W www.mottmac.com

Cork
City Council

Cork City Council
City Hall

Upper Glanmire Pedestrian Safety Scheme Schedule of Drawings

Designed	E.PETERS	EP	Eng check	A.COSTELLO		AC
Drawn	M.MATYSZCZAK	ММ	Coordination	A.COSTELLO		AC
Dwg check	E.PETERS	EP	Approved	J.HAWE		JH
MMD Project Number		Scale at A1			Security	

MMD Project Number Scale at A1 Security 229101013 STD

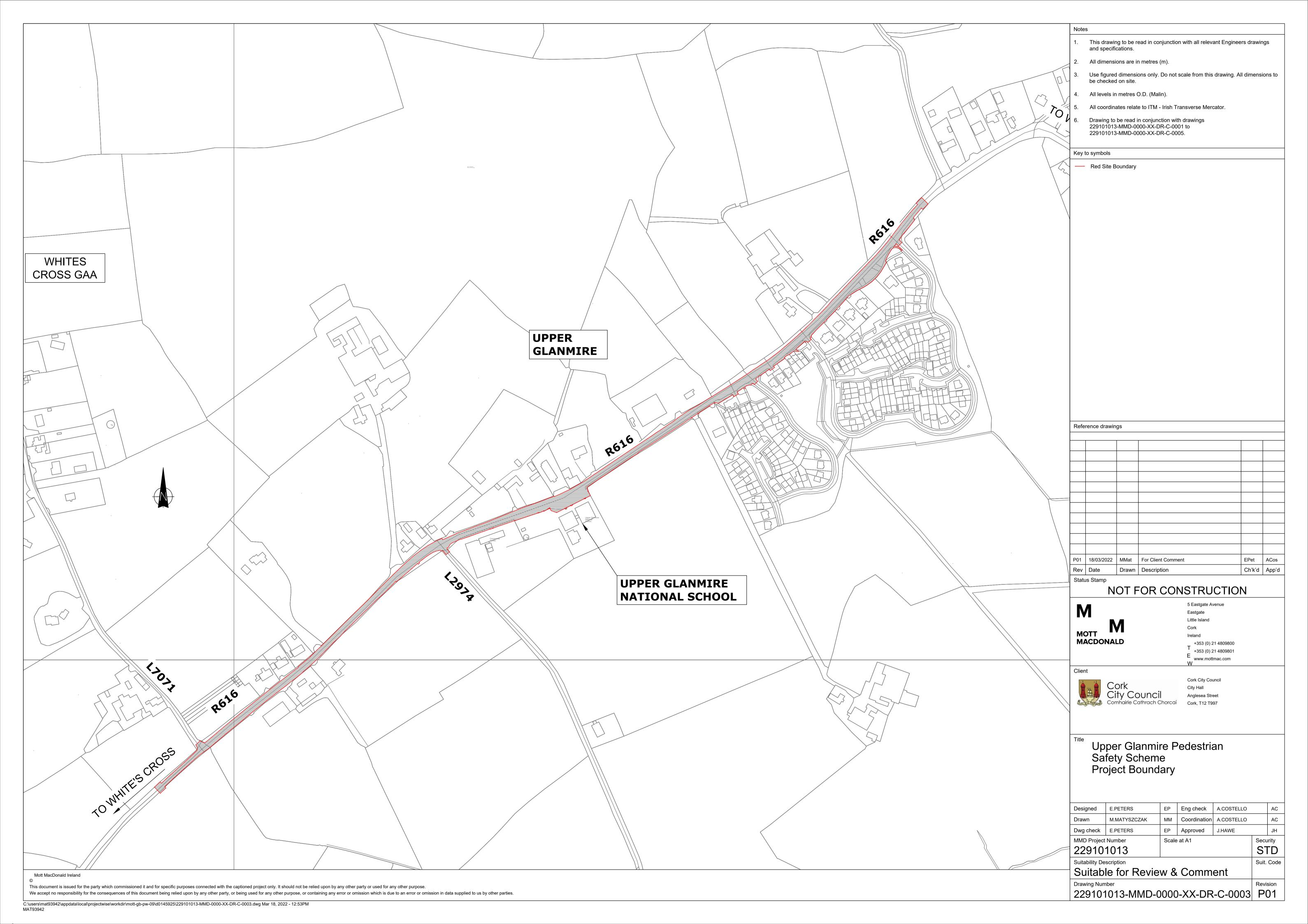
Suitability Description Suitable for Review & Comment

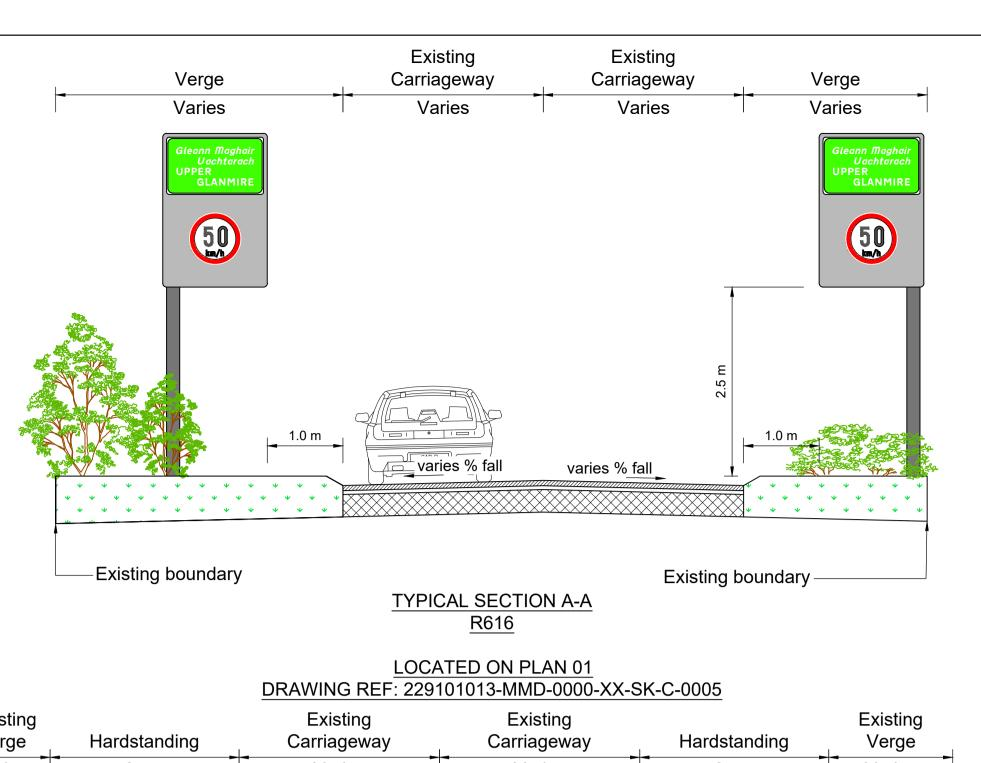
Drawing Number Revision 229101013-MMD-0000-XX-DR-C-0002 P01

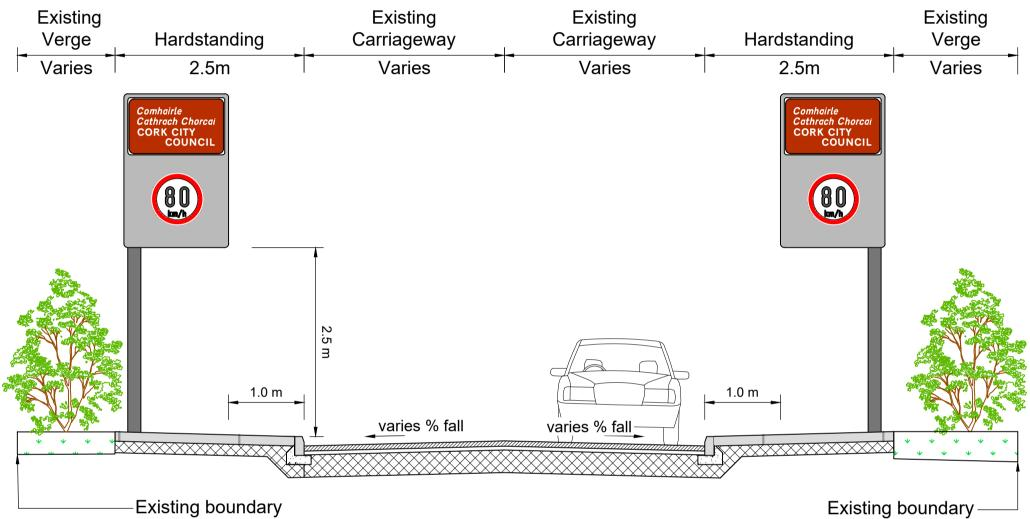
© Mott MacDonald Ireland

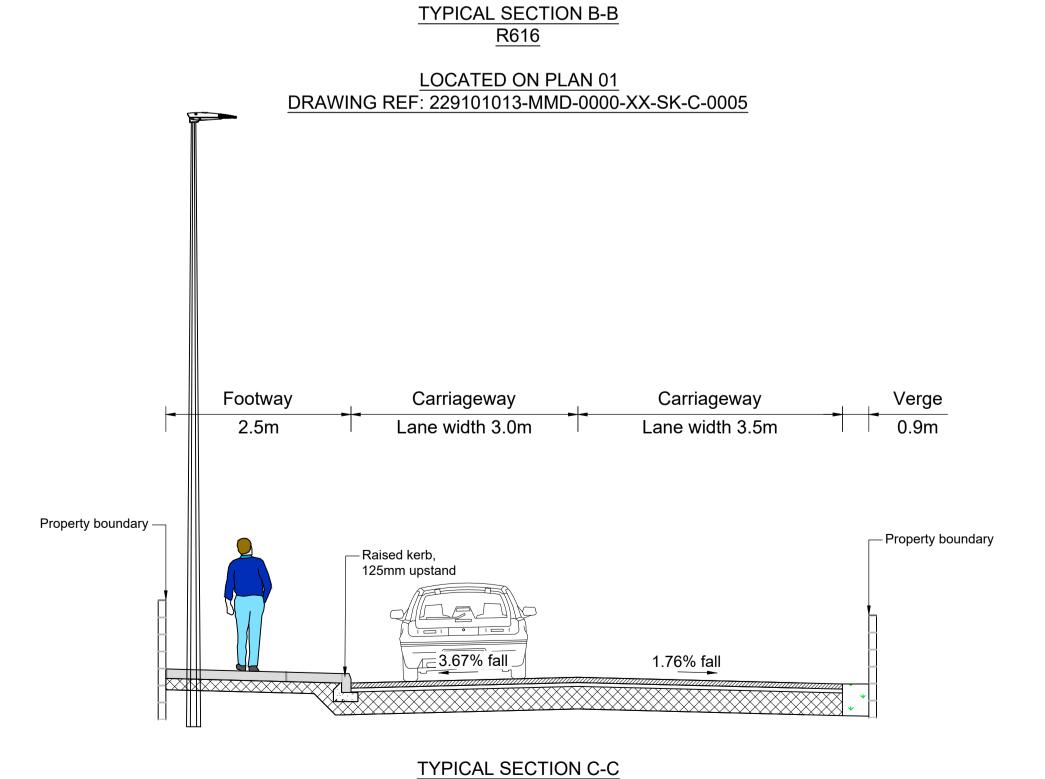
This document is issued for the party which commissioned it and for specific purposes connected with the captioned project only. It should not be relied upon by any other party or used for any other purpose.

We accept no responsibility for the consequences of this document being relied upon by any other party, or being used for any other purpose, or containing any error or omission which is due to an error or omission in data supplied to us by other parties.









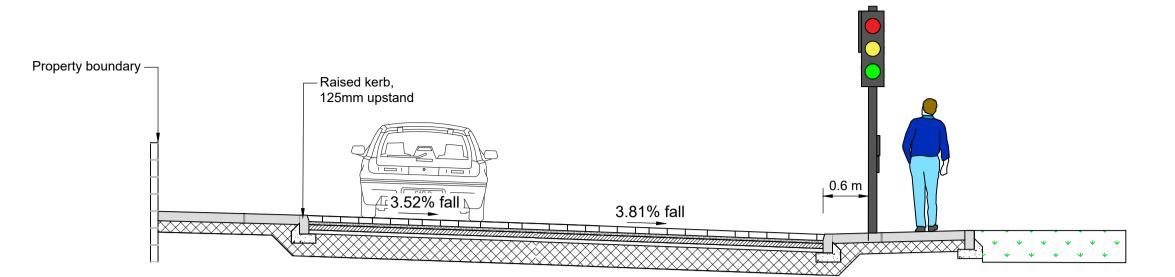
R616

LOCATED ON PLAN 01

DRAWING REF: 229101013-MMD-0000-XX-SK-C-0005

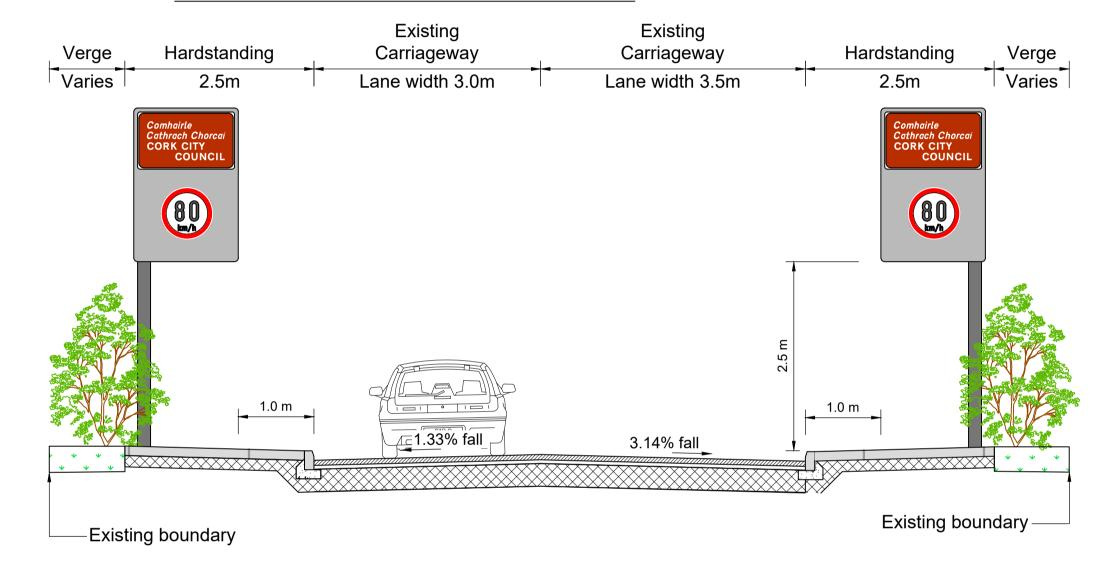
SCALE 1:500 @ A1 Footway Carriageway Carriageway Footway Verge

2.0m Lane width 3.0m Lane width 3.80m 2.0m Varies



TYPICAL SECTION D-D R616

LOCATED ON PLAN 02 DRAWING REF: 229101013-MMD-0000-XX-SK-C-0005



TYPICAL SECTION E-E R616

LOCATED ON PLAN 04 DRAWING REF: 229101013-MMD-0000-XX-SK-C-0005

DRAWING REF: 229101013-MMD-0000-XX-SK-C-0005							
Verge	Existing Carriageway	Existing Carriageway	Verge				
2.7m	Lane width 3.5m	Lane width 3.0m	3.0m				
Gleann Maghair Uachtarach UPPER GLANMIRE	2.5 m 3.14% fall	1.33% fall	Gleann Maghair Uachtarach UPPER GLANMIRE				
* * * * * *	<u> </u>	<u> </u>	· · · · · · · · · · · · · · · · · · ·				
Existing boundary			Existing boundary——				

TYPICAL SECTION F-F R616

LOCATED ON PLAN 04
DRAWING REF: 229101013-MMD-0000-XX-SK-C-0005

Notes

- 1. This drawing to be read in conjunction with all relevant Engineers drawings and specifications.
- 2. All dimensions are in metres (m).
- 3. Use figured dimensions only. Do not scale from this drawing. All dimensions to be checked on site.
- 4. All levels in metres O.D. (Malin).
- 5. All coordinates relate to ITM Irish Transverse Mercator.
- 6. Drawing to be read in conjunction with drawings 229101013-MMD-0000-XX-DR-C-0001 to 229101013-MMD-0000-XX-DR-C-0004

Key to symbols

Reference drawings

NOT FOR CONSTRUCTION

MOTT MACDONALD

Status Stamp

5 Eastgate Avenue
Eastgate
Little Island
Cork
Ireland
T +353 (0) 21 4809800
F +353 (0) 21 4809801

W www.mottmac.com

Client



Cork City Council City Hall Anglesea Street

Upper Glanmire Pedestrian Safety Scheme Typical Cross Section

Designed E.PETERS EP Eng check A.COSTELLO AC

Drawn M.MATYSZCZAK MM Coordination A.COSTELLO AC

Dwg check E.PETERS EP Approved J.HAWE JH

MMD Project Number Scale at A1 Security

229101013 Suitability Description Suitable for Review & Comment

229101013-MMD-0000-XX-DR-C-0004 P01

@ Matt Mas Danield

© Mott MacDonald Ireland

This document is issued for the party which commissioned it and for specific purposes connected with the captioned project only. It should not be relied upon by any other party or used for any other purpose.

We accept no responsibility for the consequences of this document being relied upon by any other party, or being used for any other purpose, or containing any error or omission which is due to an error or omission in data supplied to us by other parties.

